

Rare Earths, Gallium Nickel & Copper

RIU Resources Round-Up Conference | Sydney

ASX:TMX | MAY 2024





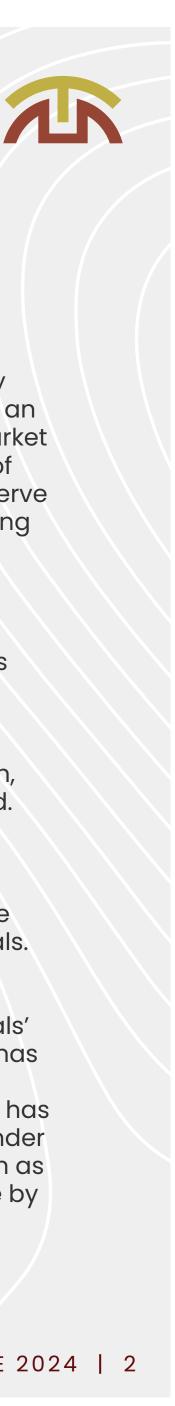
Cautionary Statements & Disclaimer

This presentation has been prepared by Terrain Minerals. It should not be considered as an offer or invitation to subscribe for, or purchase, any securities in Terrain Minerals, or as an inducement to make an offer or invitation with respect to those securities in any jurisdiction.

This presentation contains general summary information about Terrain Minerals. The information, opinions or conclusions expressed in the course of this presentation should be read in conjunction with Terrain Minerals' other periodic and continuous disclosure announcements lodged with the ASX, which are available on Terrain Minerals' website. No representation or warranty, expressed or implied, is made in relation to the fairness, accuracy or completeness of the information, opinions and conclusions expressed in this presentation.

This presentation includes forward looking information regarding future events, conditions, circumstances and the future financial performance of Terrain Minerals. Often, but not always, forward looking statements can be identified by the use of forward looking words such as "may", "will", "expect", "intend", "plan", "estimate", "anticipate", "continue", and "guidance", or other similar words and may include statements regarding plans, strategies, objectives of management, anticipated production or construction commencement dates, expected costs or production outputs. Such forecasts, projections and information are not a guarantee of future performance and involve unknown risks and uncertainties, many of which are beyond Terrain Minerals' control, which may cause actual results and developments to differ materially from those expressed or implied. Further details of these risks are set out below.

All references to future production or production guidance made in relation to Terrain Minerals are subject to the completion of all necessary feasibility studies, permit applications and approvals, construction, financing arrangements and access to the necessary infrastructure. Where such a reference is made, it should be read subject to this paragraph and in conjunction with further information about the Mineral Resources and Ore Reserves, as well as any Competent Persons' Statement included in the periodic and continuous disclosure announcements lodged with the ASX. Forward looking statements in this presentation only apply at the date of issue. Subject to any continuing obligations under applicable law or relevant stock exchange listing rules, in providing this information Terrain Minerals Limited does not undertake any obligation to publicly update or revise any of the forward looking statement or to advise of any change in events,



conditions or circumstances on which any such statement is based.

There are a number of risks specific to Terrain Minerals and of a general nature which may affect the future operating and financial performance of Terrain Minerals and the value of an investment in Terrain Minerals including, but not limited to, economic conditions, stock market fluctuations, commodity demand and price movements, access to infrastructure, timing of environmental approvals, regulatory risks, operational risks, reliance on key personnel, reserve end resource estimations, native title and title risks, foreign currency fluctuations and mining development, construction and commissioning risks.

All currency amounts are in Australian dollars unless otherwise stated.

No new information

This presentation does not contain any new data, results or information, with all references clearly notated within the relevant page or section of the presentation and documented within the list that follows on this page.

Terrain Minerals is not aware of any new information or data that materially affects the information included in the original market announcements referred to in this presentation, and that all material assumptions and technical parameters have not materially changed.

Photographs

Photographs used in this presentation which do not have descriptions are for illustration purposes only and should not be interpreted to mean that any person shown endorses the presentation or its contents, or that the assets shown in them are owned by Terrain Minerals.


Competent Person's Statement

The information in this presentation that relates to exploration results within Terrain Minerals' tenements has been compiled by Mr Benjamin Bell, consultant to Terrain Minerals. Mr Bell has over 20 years' experience in exploration and evaluation of mineral properties throughout Australia and overseas. Mr Bell is a Member of the Australian Institute of Geoscientists and has sufficient experience that is relevant to the style of mineralisation and types of deposits under consideration and to the activities that he is undertaking to qualify as a Competent Person as defined in the JORC Code 2012. Mr Bell has consented to the inclusion of statements made by him, in the form and context in which they appear within this presentation and has not withdrawn consent prior to the release of this presentation.

TERRAIN MINERALS **References**

1. Terrain Minerals Ltd, ASX announced dated 11 March 2024 2. Terrain Minerals Ltd, ASX announced dated 11 March 2024 3. Terrain Minerals Ltd, ASX announced dated 11 March 2024 4. Terrain Minerals Ltd, ASX announced dated 11 March 2024 5. Terrain Minerals Ltd, ASX announced dated 11 March 2024 6. Terrain Minerals Ltd, ASX announced dated 22 February 2024 7. Terrain Minerals Ltd, ASX announced dated 22 February 2024 8. Terrain Minerals Ltd, ASX announced dated 11 March 2024 9. Terrain Minerals Ltd, ASX announced dated 11 March 2024 10. Terrain Minerals Ltd, ASX announced dated 22 February 2024 11. Terrain Minerals Ltd, ASX announced dated 22 February 2024 12. Terrain Minerals Ltd, ASX announced dated 23 October 2023 13. Terrain Minerals Ltd, ASX announced dated 23 October 2023





Why Terrain Minerals?

Smokebush Project

- Rare Earth Element (REE) mineralisation extending over 9 kilometres (1).
- Total Rare Earth Oxide (TREO) grades exceed 1000ppm (2).
- Magnetic Rare Earth Oxide (MREO) averaging 23% of TREO (3).
- Neodymium (Nd) + Praseodymium (Pr) averaging 80% of MREO (4).
- Assay results from ~5000 metres of drilling to be received in mid May (5).
- Mineral Resource drilling program scheduled to commence from June 2024.

Lort River Project

- Potential repetition of Nova nickel "eye" feature present (6).
- Bedrock conductor already detected within Terrain's "eye" feature (7).
- Detailed airborne electromagnetic (EM) survey commencing in May 2024 (8).

Project Pipeline

Lithium and Copper/Gold - See Appendix.





TERRAIN MINERALS **Company Profile**

Capital Structure

Shares on Issue:	1.423 Million
Unlisted Options Various expiry dates / prices	126 Million
Market Cap (Million):	6.0
Cash at Hand (Million):	(March Q end) \$0.761
Debt	Nil
Share Price	\$0.005
Major Shareholders	
Тор 20:	38.2%
Тор 100:	71.4%
Board & Associated:	12.7%
No. of Shareholders:	1,206

Board Members

Justin Virgin	Executive Director
Xavier Braud	Non-Executive Director - Geology
Johannes Lin	Non-Executive Director

Geraldton -

*Application pending

ASX code: TMX



WESTERN AUSTRALIA



QUEENSLAND

Biloela 🔾

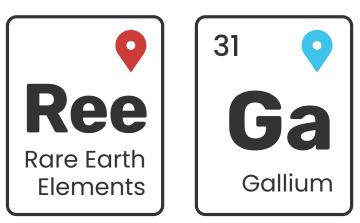
Brisbane •

Key

- Gold Projects
- Lithium Projects
- Gallium Projects
- C Rare Earths Projects
- O Copper Projects



TERRAIN MINERALS **Smokebush Project**



Located 350 kilometres north of Perth.

300km2 of tenure within Western Australia's emerging Midwest REE district.

Proven host of high grade Clay REE and Gallium mineralisation.

Located in new emerging high grade REE district.

Benefits from close proximity to existing mining and related infrastructure.

WA

Geraldton —

0

Pettine

SMOKEBUSH PROJECT



TERRAIN MINERALS Smokebush Project | REE

Maiden drilling totalling 6611 metres returned thick zones of high grade Clay REE mineralisation.

Only bottom of hole sample assays received to date.

Selected holes include(8):

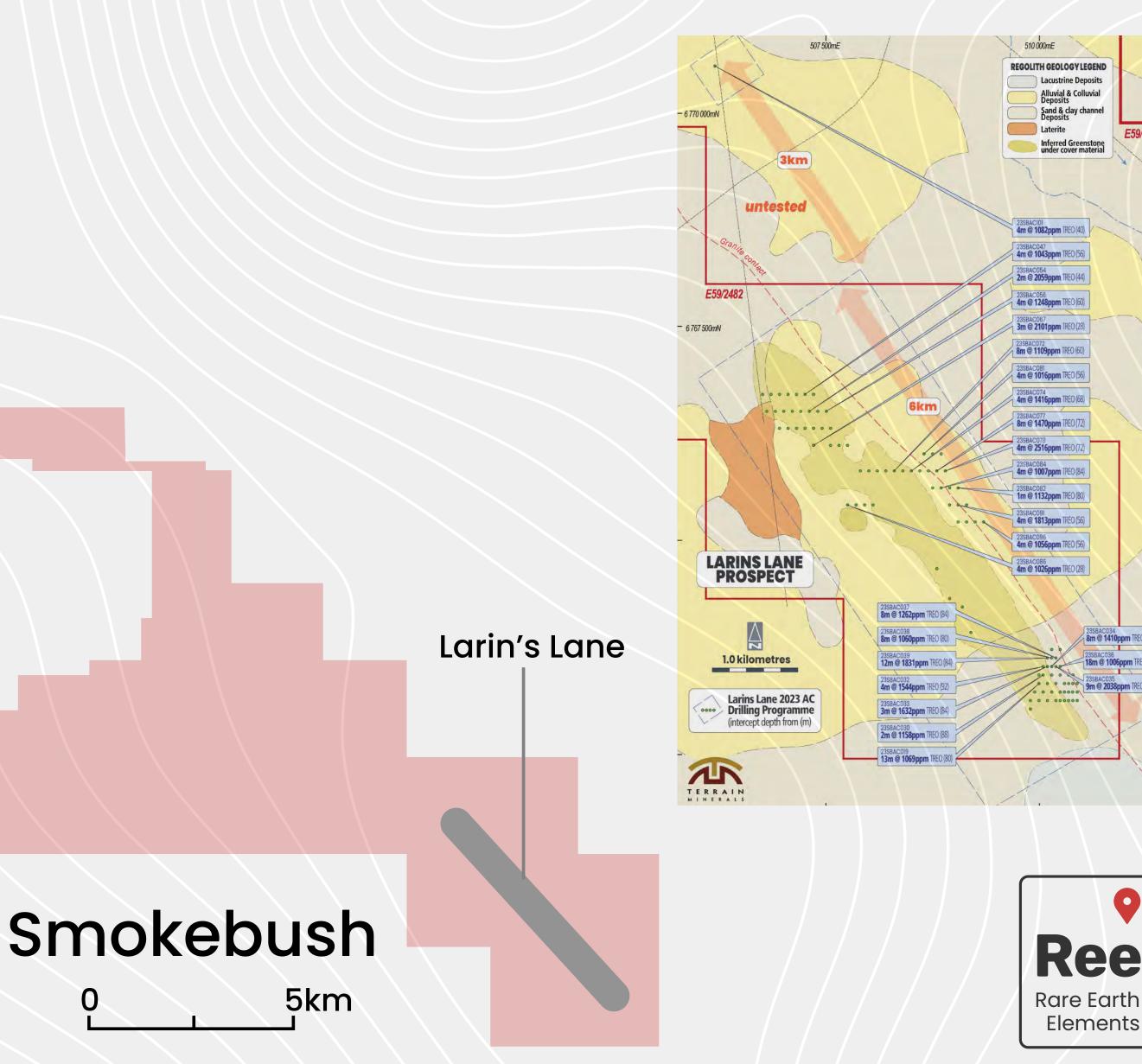
- 13 m @ 1,069ppm TREO from 80m (23SBAC019)
- 18 m @ 1,004ppm TREO from 84m (23SBAC036)

Assays from the near surface section of each hole due in mid May.

Metallurgical test work underway.

Targeting maiden Mineral Resource in December quarter 2024.







TERRAIN MINERALS Smokebush Project | Gallium

High grade Gallium clays potentially associated with REE mineralisation.

Selected holes include(9):

- 20 m @ 48.33 grams per tonne Ga₂O₃ from 4m (23SBAC045)
- 8 m @ 46.77 grams per tonne Ga_2O_3 from 24m (23SBAC071)

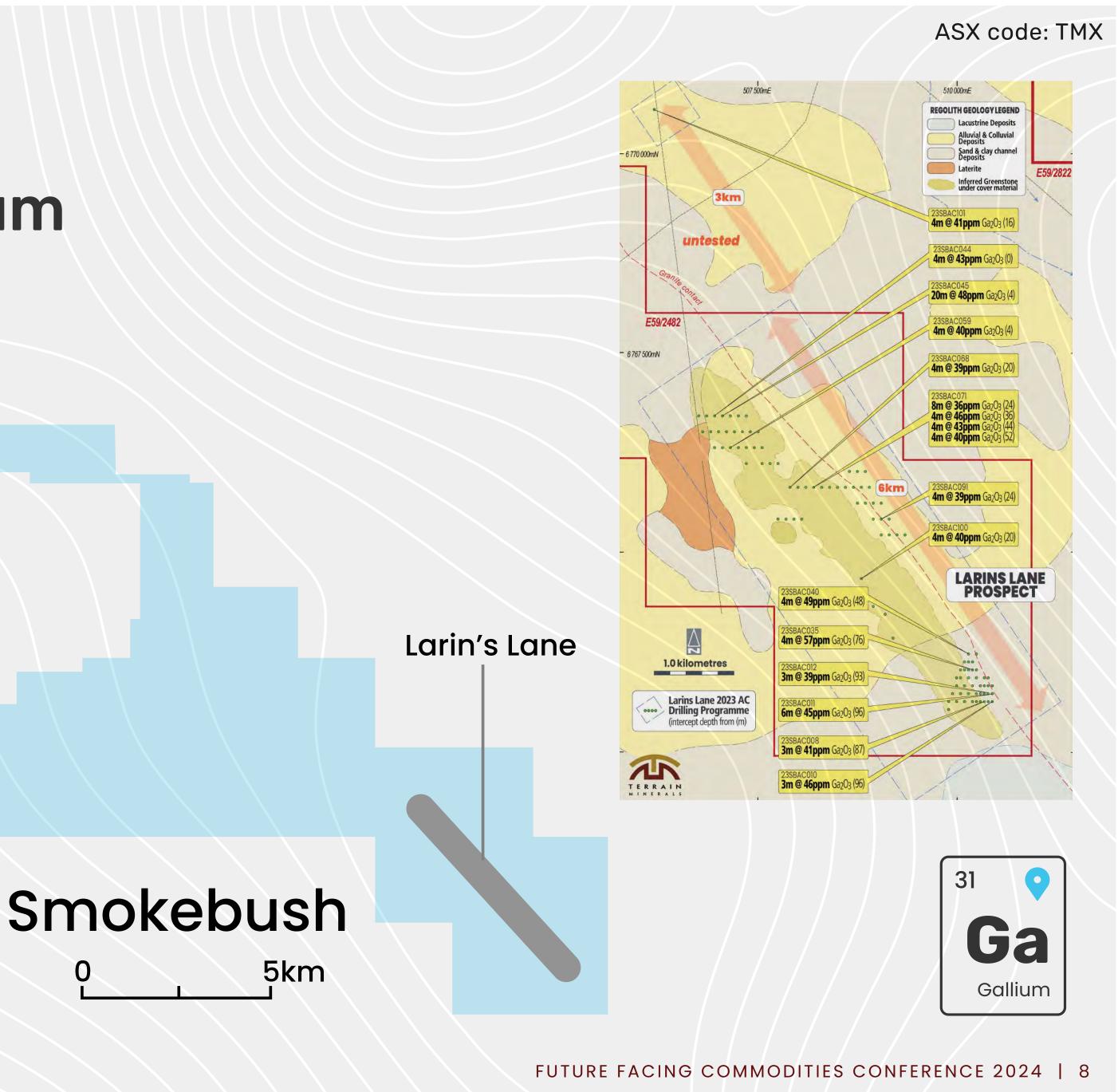
Assays from a further 5000 metres of drilling expected by mid May.

Follow-up 3000 metre drill program scheduled to commence by June 2024.

On-going discussions with prospective industry and offtake partners.

0





TERRAIN MINERALS What is Gallium?

Gallium is classified as a critical metal by the USA, United Kingdom , European Union and Australia.

Main applications are in defence, semi-conductors and computer chips, electronic circuitry and photovoltaic cells.

Presently, 98% of global supply is ex-China USA and European semi-conductors manufactures actively encouraging a more geographically balanced supply chain.

Terrain is rapidly expanding its Gallium focus to dovetail with the exponential growth of generative AI (and the associated demand for semi-conductors).


Gallium chips and other electrical components draw less power, are faster and allow for miniaturisation.





Smokebush Project Forward Program

Receipt of assays from December 2023 drilling	Q2	Q3	Q
Follow-up drilling			
Metallurgical test work			
Maiden REE + Gallium Mineral Resource			



TERRAIN MINERALS **Lort River Project**



Located 650 kilometres southeast of Perth.

640km2 of tenure along interpreted strike of IGO's Nova nickel-copper mine.

Nova-style "eye" feature (with conductor) identified within project (10).

Terrain has confirmed REE and Gallium mineralisation across the tenement package which sits within an emerging REE province.



LORT RIVER PROJECT

Esperance

NG COMN **OD**



TERRAIN MINERALS Lort River Project | Nickel

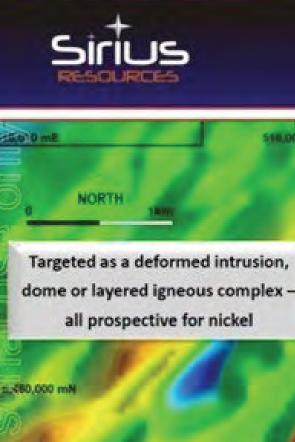
Same geological belt as Nova- Bollinger nickel-copper ore body.

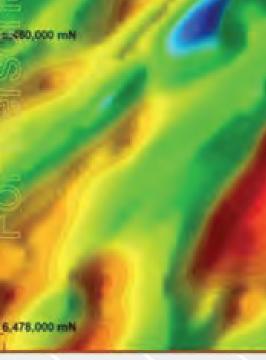
Same characteristics "eye"(11) feature in our aeromagnetic data.

We know that Nova-style nickel-copper ore bodies occur as clusters.

And we know that IGO purchased Nova for \$1.8 billion back in 2015.

Airborne electromagnetic survey to test for sulphide bodies planned for May 2024.



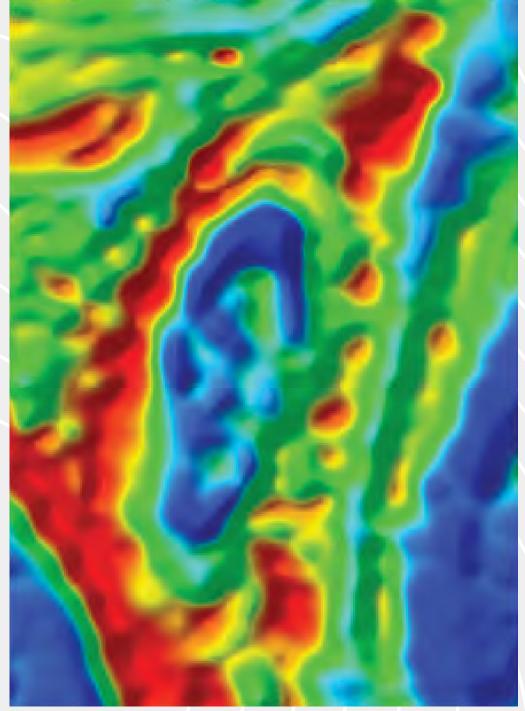


28

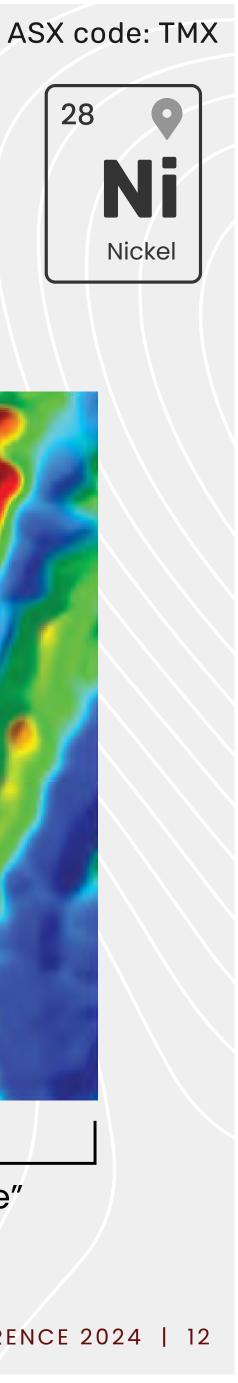
DISCOVERY - THE EYE

Mineralisation appears to be a modified mafic intrusive associated magmatic sulphide deposit

Nova "eye"



Terrain Minerals' "eye"



TERRAIN MINERALS **Lort River Project | Nickel**

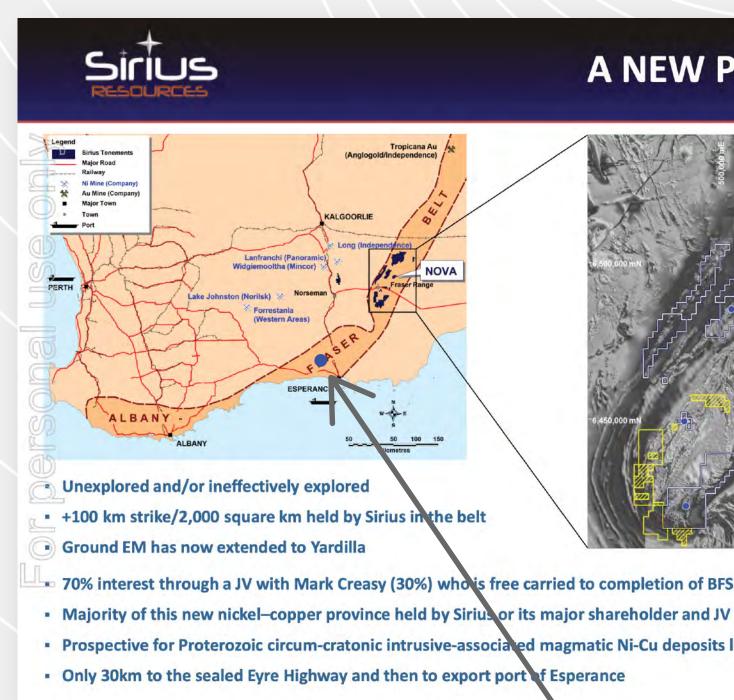
Nova was meant to be part of a "New Province". So where are the other nickel-copper orebodies?


Following the discovery of the Nova orebody, Sirius Resources were adamant that:

- Nova is not a standalone deposit.

- the entire Albany – Fraser Belt appears perspective for magmatic nickel-copper mineralisation.

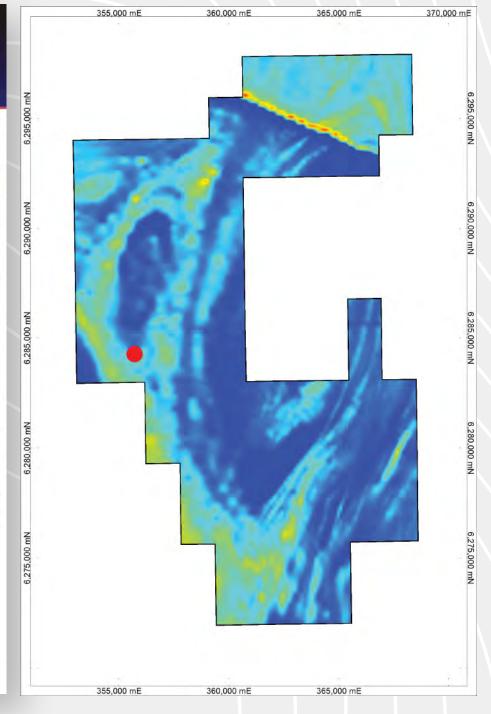
Terrain Minerals' Lort River Project is located squarely within the Albany Fraser Belt, approximately 300 kilometres southwest of the Nova orebody.







- Majority of this new nickel-copper province held by Sirius or its major shareholder and JV partner, Mark Creasy Prospective for Proterozoic circum-cratonic intrusive-associated magmatic Ni-Cu deposits like those in Canada 19



Location of Terrain Minerals' **Lort River Project**

TERRAIN MINERALS Lort River Project | REE & Gallium

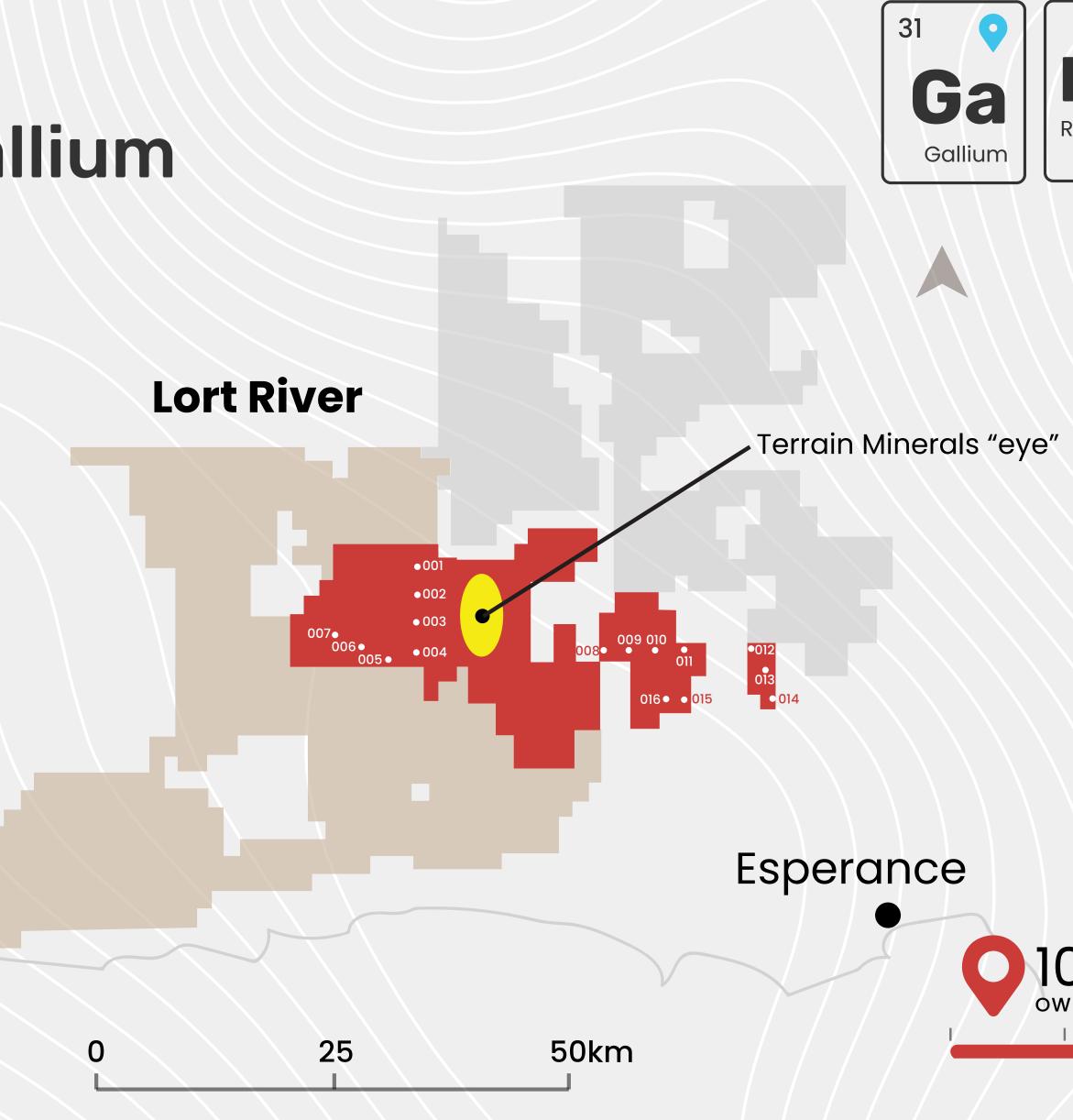
- Highly successful reconnaissance drilling campaign, 16 holes for 300m, drilled with 7 returning encouraging Clay REE mineralisation.
- First pass, drilling consisted of wide-spaced (3km) completed along road verges across the three tenements with all returning significant intersections.
- Remarkably High Magnetic Rare Earth Oxide (MREO) content that includes the in-demand permanent magnetic metals of Neodymium (Nd) and Praseodymium (Pr), which were encountered during the drill program and run as high as 43% of the Total Rare Earth Oxide (TREO) grade (12).

Selected drilling intersections included (13):

- 12m @ 614ppm TREO from 26m down hole (hole 23LRAC001)# 38m @ 34.1g/t - Ga2o3 from surface (hole 23LRAC001)#
- 6m @ 900ppm TREO from 18m down hole (hole 23LRAC005)# • 32m @ 36.8 g/t - Ga2o3 from 13m down hole (hole 23LRAC005)#

Note: Above same drilling campaign/holes with Lort River Gallium results. # Gallium mineralization also identified in these REE intersections.

• Terrain is part of the Minerals Research Institute of Western Australia. (MRIWA) projects M10500 partly industry funded study on WA REE including metallurgical analysis.





TERRAIN MINERALS **Lort River Project** Forward Program

	Q2	Q3	Q4
Airborne Electromagnetic (AEM / VTEM) survey			
Follow-up ground EM survey			
Drill testing of EM conductors			



TERRAIN MINERALS Summary

Smokebush – Larins Lane (Clay REE & Gallium) Prospect

- Located in the newly emerging WA Mid-West High Grade REE district.
- Only ~25% of samples received back, with only 4 of 101 holes with a complete data set.
- ~5000 meters of drilling due back in mid May testing for REE & Gallium mineralisation in the shallower zones.
- Resource estimate calculation & stage two drilling to establish a JORC compliant resource.

Lort River – Nickel "EYE" and Clay REE & Gallium

- Extensive Clay REE & Gallium identified in drilling across tenement package with follow up drilling planned.
- Exciting new "EYE" feature identified (with new conductor) Sulphide Ni/Cu deposit known to existing clusters only NOVA identified to date.
- "EYE" located in under explored farming district of the Southern Albany Fraser mineralised belt.
- Maiden Airborne Electromagnetic survey to properly tested for sulphide bodies, planned for May 2024.
- Drilling to test of Conductors for Sulphide mineralisation.

High Quality Project Pipeline

Projects: Lithium, Copper/gold and REE – Refer to following appendixes.




Appendix





terrain minerals Carlindie Project



Located 90 kilometres south-east of Port Hedland Western Australia.

Tenement applications cover 839km2.

Along strike of Wildcat Resources Bolt Cutter Lithium Project.

Neighbours SQM and Kali Metals Pilbara Lithium Project.

*Application pending.

Port Hedland









TERRAIN MINERALS **Carlindie Project | Lithium**

Located 90km S/E of Port Headland & covering 839 km2. ~50km N/E of Pilbara Minerals, Pilgangoora mine.

Terrain is seeking to fast track granting of this tenement. Terrain will then undertake a 500m x 500m soil sampling program over the entire tenement package area.

Field work to commence immediately following the grant of tenement including soil sampling and follow up drilling.

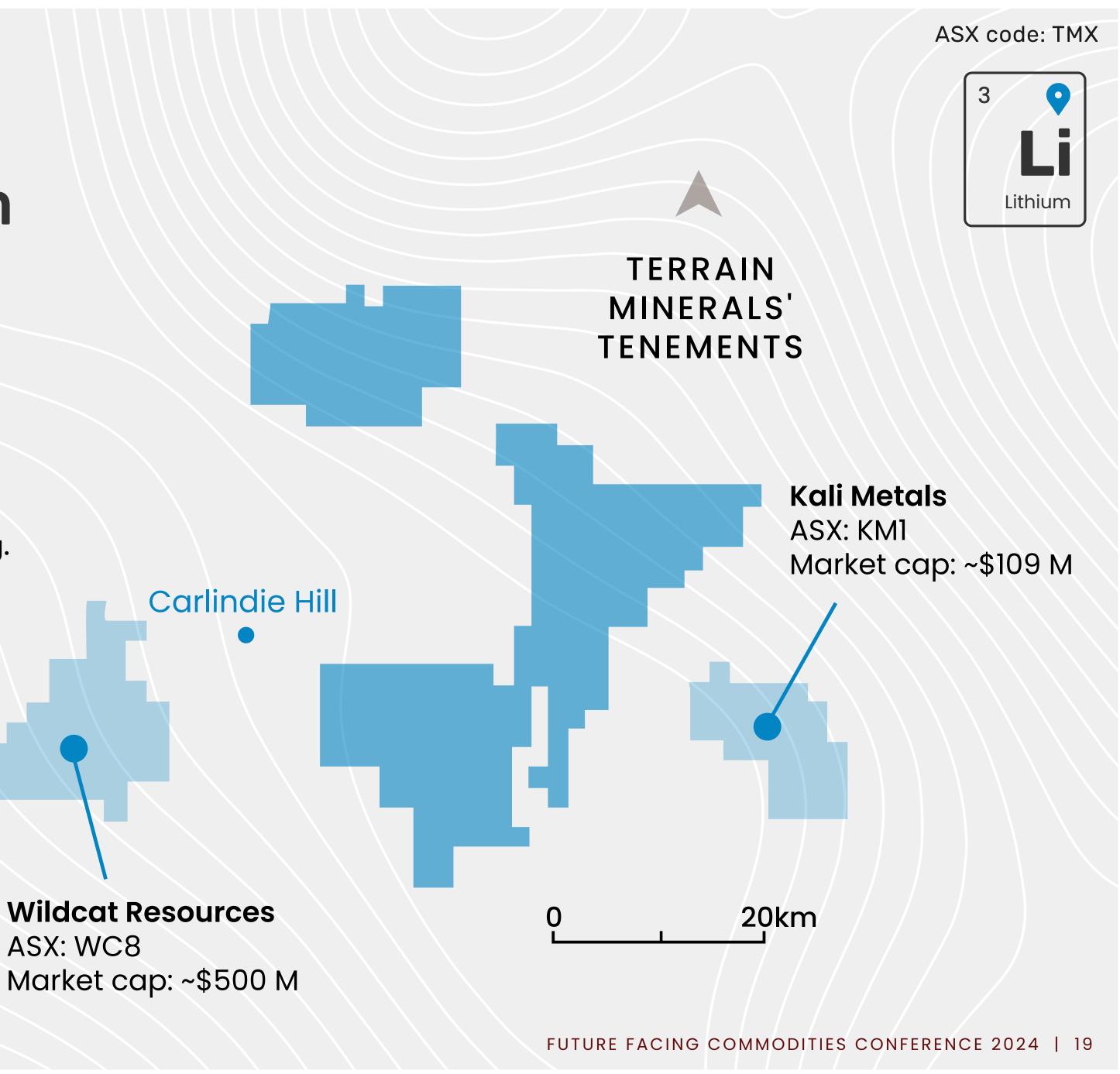
Desktop studies have identified key areas fitting to Terrain's internal geological modelling.

Terrain's Carlindie Project is under 3m of soil cover and in a favourable geological setting within WA's premier Lithium district.

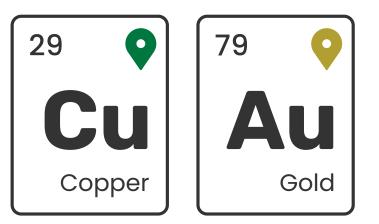
*Application pending



ASX: WC8



TERRAIN MINERALS Biloela Project



Located 400 kilometres northwest of Brisbane.

Exploration permits totalling 2,462km2 of tenure.

Seven historic copper-gold mines reported within Biloela Project.

Ten additional mineralisation occurrences reported across the project.

Independent review confirmed volcanogenic massive sulphide (VMS), porphyry copper-gold and epithermal gold mineral systems present within the project area.

*Application pending.



QLD



Brisbane



TERRAIN MINERALS **Biloela Project | Copper**

The Biloela Project lies 13 kilometres north of the Cracow Gold Mine in the Glandore and Theodore region of Queensland.

Extensive ~2,500km2 tenement area, first identified by Rio Tinto, Gold Fields Limited and Newcrest Mining Limited.

The northwest-trending faults within the north-eastern part of the Biloela Project are similar to those present at the Cracow Gold Mine and are considered the most prospective for epithermal-style gold mineralisation.

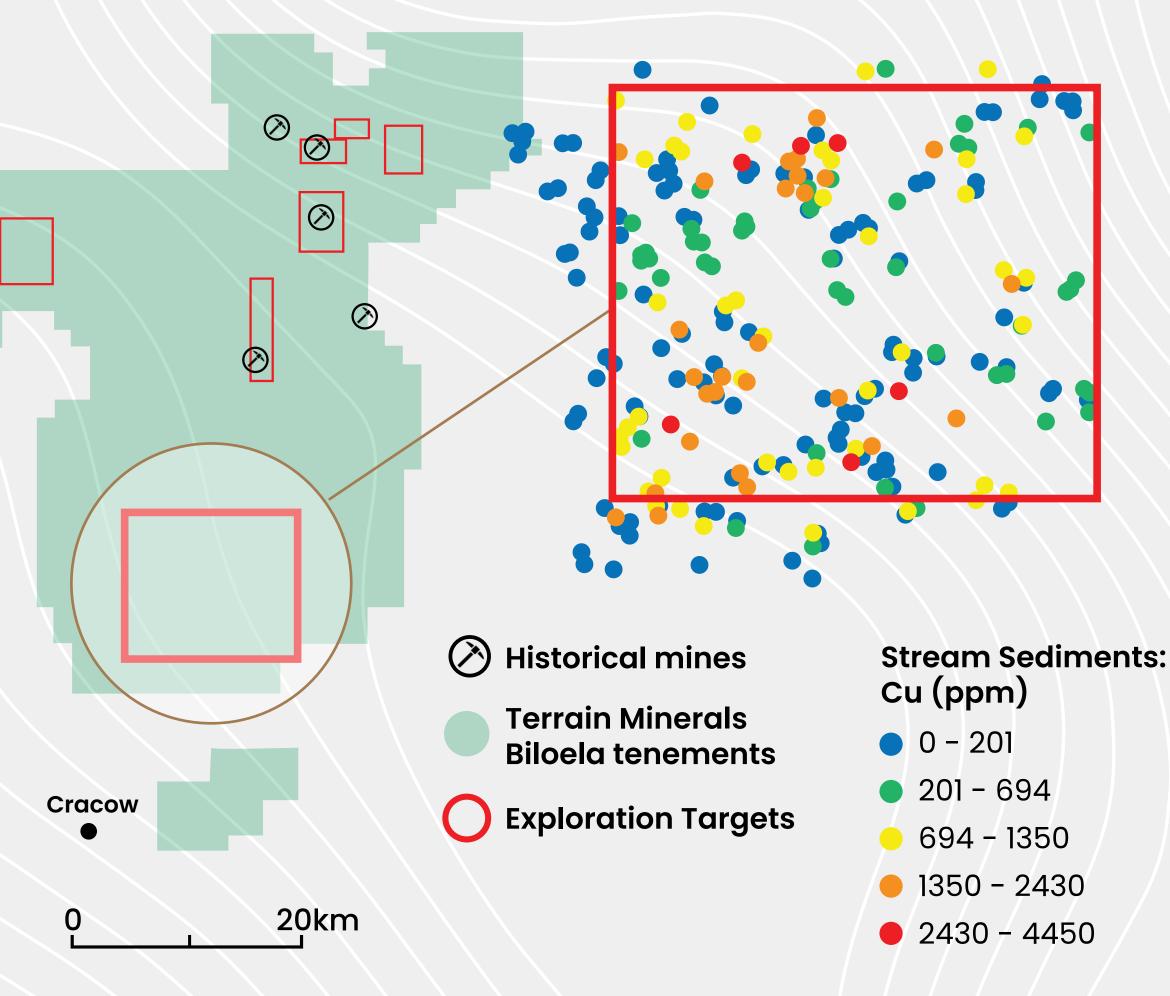
Terrain's internal geological team has identified 7 potential copper and gold sites.

*Application pending





TERRAIN **MINERALS TENEMENTS**



TERRAIN MINERALS MUKINDUGIN Project



Located within the Mukinbudin region of Western Australia, being approximately 300 kilometres east of Perth.

Extensive 1,408km2 tenement area adjoining both Rio Tinto's and IGO's tenement holdings.

Highly prospective for primary (hard rock hosted) light and heavy rare earth mineralisation.

Mukinbudin one of the very few regions of Australia known to host NYF (Niobium-Yttrium-Fluorine) pegmatites.

* Application pending





MUKINBUDIN* PROJECT

Perth

URE FACING COMMODITIES CONFERENCE 202

Mukinbudin Project | REE

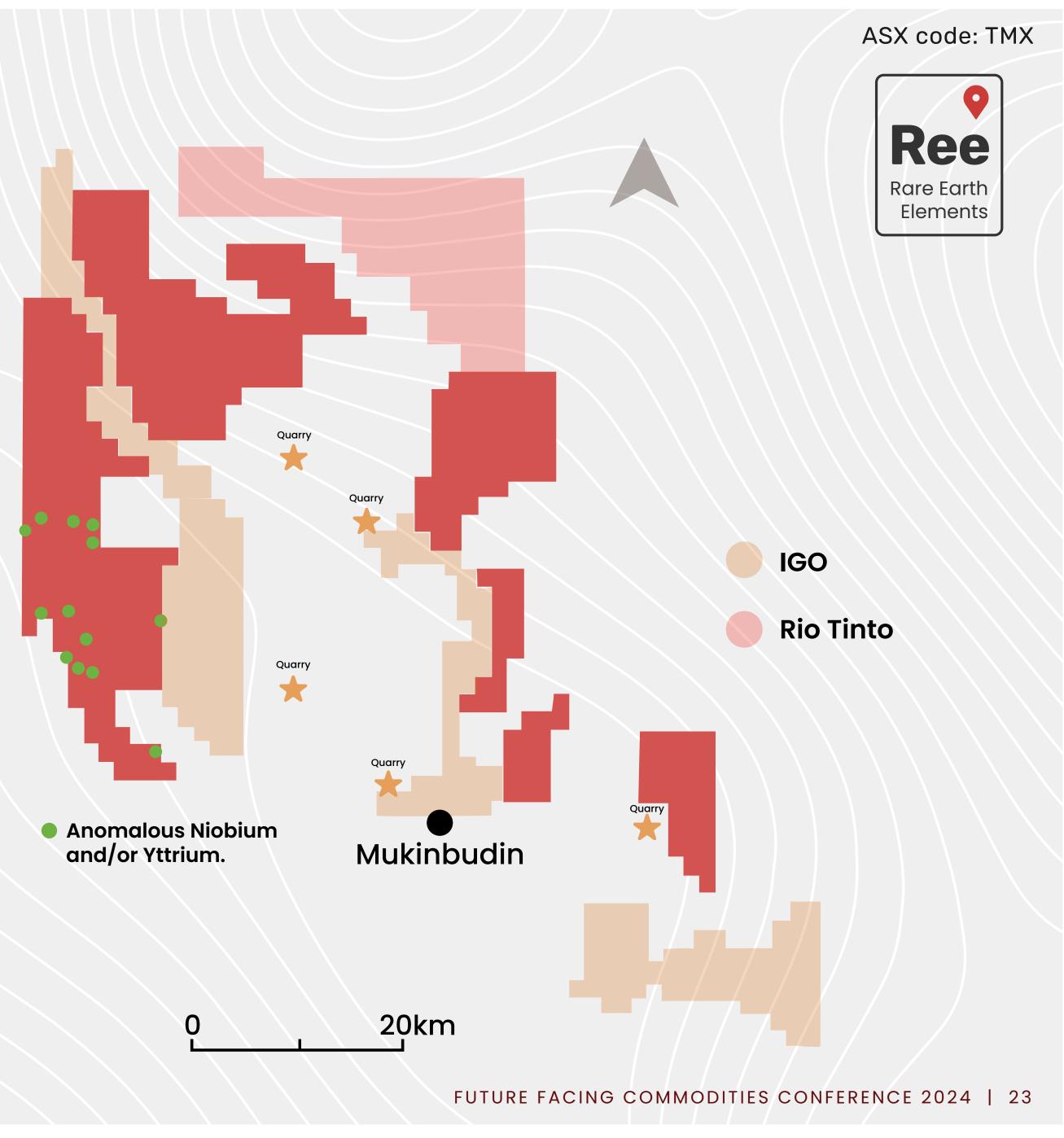
NYF (Niobium-Yttrium-Fluorine) pegmatites enriched in light and heavy rare earth mineralisation as well as Gallium.

More than thirteen anomalous Niobium-Yttrium zones already identified within Terrain Minerals' Mukinbudin project area.

Drill testing of known Niobium-Yttrium anomalies to commence immediately after tenement is granted.

*Application pending





Want to know more? Contact **Terrain Minerals**

Principal Registered Office

Suite 2, 28 Outram Street, West Perth, Western Australia, 6005 Australia PO Box 79, West Perth WA 6872 Telephone: +61 8 9381 5558 terrain@terrainminerals.com.au

Share Register

Computershare Investor Services Pty Ltd Level 11, 172 St Georges Terrace, Perth, Western Australia, 6000 Australia Telephone: +61 8 9323 2000

terrainminerals.com.au

TERRAIN MINERALS



Exploration to support new & emerging technologies

ASX:TMX

